

A regional perspective on what has been done so far to achieve the vision of integrated statistical and geospatial information, and how the journey is going

Ekkehard PETRI – European Commission/ DG Eurostat



An operating manual for spaceship Earth





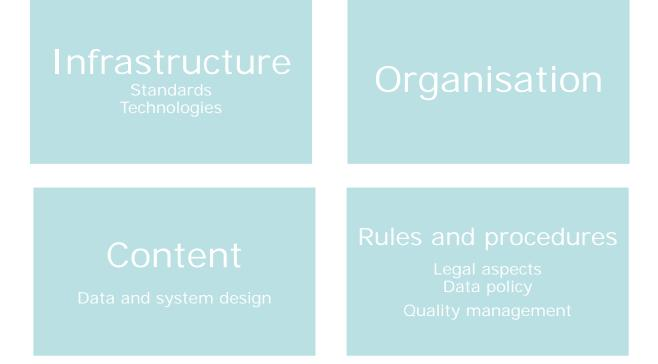


©NASA

2014 Global Forum on the integration of statistical and geospatial information



Dimensions of the integration process





Organisation

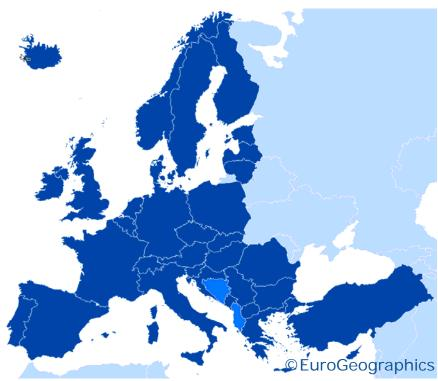
2014 Global Forum on the integration of statistical and geospatial information





The European Statistical System

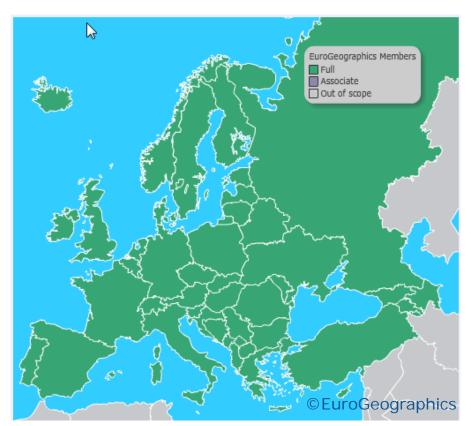
- 36 Member Countries
- covers~615 million people
- Strong partnership between the European statistical office (Eurostat) and the national institutes





NMCA community - EuroGeographics

- Association of National Mapping and Cadastral Authorities
- 45 Member Countries
- Voluntary association with a Head Office





Differences between statistical and geospatial community

European Statistical System (ESS)

- Sound legal basis (national and European)
- High degree of harmonisation
- Strong quality framework
- Open data policy

Geospatial system (NMCAs)

- No European legal basis
- High quality data, but only partially internationally aligned
- Usage restrictions and diverse licensing situation
- Issues with funding open data





Common challenges

- Scarce resources (financial and human)
- Data revolution with increasing role of alternative data sources (Voluntary and Big Data)
- Increasing complexity of our societies with major trends like globalisation, the financial crisis, and limited resources, asking for new, more timely products and services
- Increasing demand for evidence based public actions



Achievements

- Recognition of the importance of the topic at senior management level
- Full consensus on the usefulness of location aspects for public data and statistical information
- High degree of involvement of a number of NSIs
- Eurostat task force working on the topic
- UN-GGIM expert group
- Continued financial support from the European Commission for implementing projects
- UN-GGIM



Important platforms of co-operation

- Forthcoming establishment of UN-GGIM: Europe (senior level)
- The European Forum for Geography and Statistics EFGS <u>www.efgs.info</u>
 - Voluntary network of experts
 - Brings together producers and users
 - Two pillars
 - Flagship project GEOSTAT Annual conferences

EUROPEAN FORUM FOR GEOGRAPHY AND STATISTICS



KRAKOW CONFERENCE 2014

22 - 24 October, Krakow, Poland

"Together now for a better future"





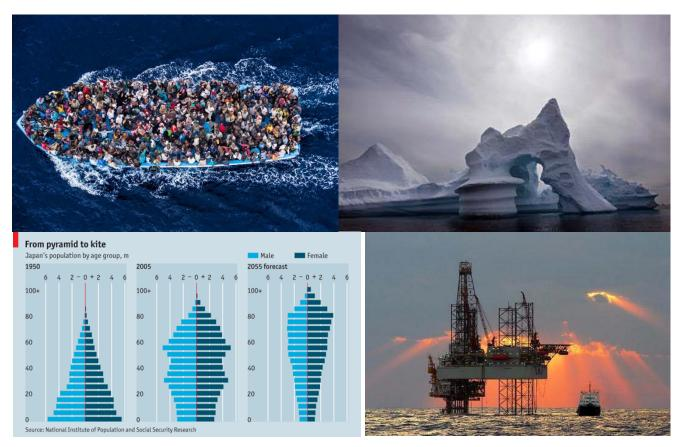


2014 Global Forum on the integration of statistical and geospatial information





Solvable Problems?








The structure of an integrated system

- Layered, object based modelling strategy
- Each layer has to cover several scale levels



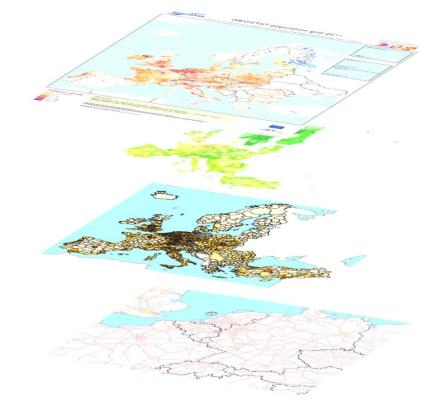


14



European Datasets

- A 1km² population grid
- Land Cover and Land Use information of High and Very High resolution from the Copernicus program
- Regional statistics at the 3rd and 2nd administrative level, some at city level
- *Midscale geographical databases* (*administrative units, topography, elevation*)



2014 Global Forum on the integration of statistical and geospatial information



Current issues - scope

Scope of INSPIRE

Annex I

- Coordinate reference systems
- 2. Geographical grid systems
- 3. Geographical names
- 4. Administrative units
- 5. Addresses
- 6. Cadastral parcels
- Transport networks 7.
- 8. Hydrography
- 9. Protected sites

Annex II

- 1. Elevation
- 2. Land cover
- Orthoimagery 3.
- 4. Geology

Annex III

- Statistical units 1.
- 2. Buildinas
- З. Soil
- 4. Land use
- 5. Human health and safety
- 6. Utility and Government services
- 7. Environmental monitoring facilities
- Production and industrial facilities 8.
- 9. Agricultural and aguaculture facilities
- 10. Population distribution demography
- 11. Area management / restriction / regulation zones & reporting units
- 12. Natural risk zones
- 13. Atmospheric conditions
- 14. Meteorological geographical features
- 15. Oceanographic geographical features
- 16. Sea regions
- 17. Bio-geographical regions
- 18. Habitats and biotopes
- 19. Species distribution
- 20. Energy resources
- 21. Mineral resources

Scope European Statistics

Statistics by theme

General and regional statistics Economy and finance

- Regions and cities (including metropolitan
- regions)
- · Maritime regions (coastal regions)
- Degree of urbanisation
- Land cover/use statistics (LUCAS)
- Rural development
- · Cohesion policy indicators

Transport

Transport

Environment and energy Environment Energy

Science and technology Science, technology and innovation

2014 Global Forum on the integration of statistical and geospatial information

16

- Household Budget Surveys International cooperation Balance of payments • Youth Enlargement countries • Crime and criminal justice European Neighbourhood • Culture Policy countries · Quality of life indicators International statistical cooperation Industry, trade and services Agriculture and fisheries International trade Structural business Agriculture • International trade statistics • Forestry Short-term business • Fisheries statistics Organic farming • Tourism Agri-Environmental Indicators Manufactured goods (Prodcom) Information society Postal services
- Population and social National accounts (including GDP) • ESA 95 Input-Output tables European sector accounts Government finance statistics

conditions

Population

Health (including health

and safety at work)

· Education and training

Labour market (including

Income, Social Inclusion

and Living conditions

Social protection

Labour Force Survey (LFS))

- Consumer Prices (HICP) (PPPs)

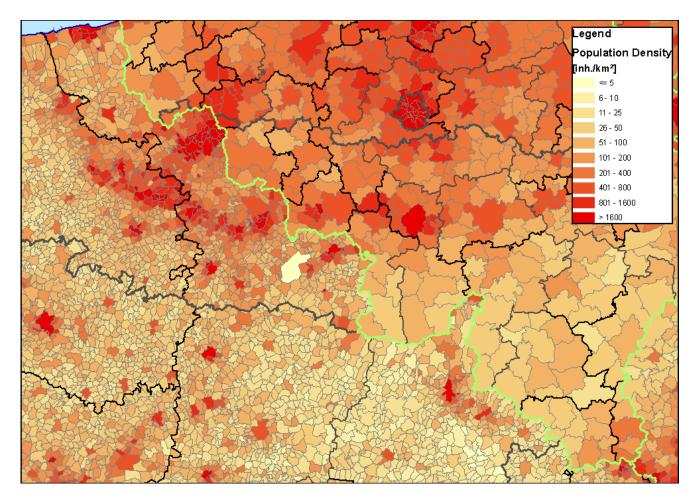
• Harmonized Indices of Purchasing power parities

• Interest rates





Issues - scale



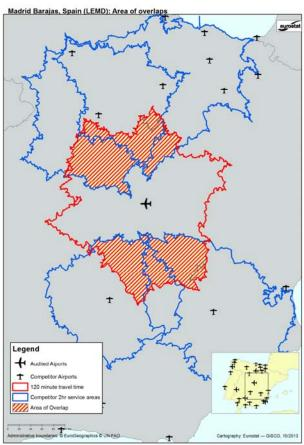
17

©EuroGeographics for the administrative boundaries



Recent example of EU spatial analysis

- Catchment areas of regional airports
- Performance audit for public investment
- Based on population grid, road-network, tourism statistics



2014 Global Forum on the integration of standing and geoopana mornanon



Achievements

- GEOSTAT project successfully created a 1km² population grid of the 2011 Census
- Population grids in the discussion for the UNECE census recommendations and the European Statistical System for the next census
- Geospatial information increasingly used in the production of statistical information
- Growing number of joint NSI NMCA projects at national and European
 level
- Growing trend towards geocoding administrative data sources
- Space data program Copernicus
- INSPIRE still with shortcomings regarding quality, scale, and creation of data.

2014 Global Forum on the integration of statistical and geospatial information





Current issues

- European statistics are mainly focused on administrations good for accounting and ex-post types of action (benchmarking among administrations).
- The current system is less suitable for preventive and re-active types of action (based on spatial temporal analysis and feedback mechanisms).
- The objects of information in the mapping and statistical community are not aligned (scope and scale).
- Geospatial information not yet internationally harmonised
- Essential economic, social, and environmental European statistics are missing at high spatial resolution.



The top two do 's for an integrated statisticalgeospatial information system

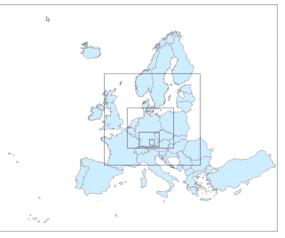


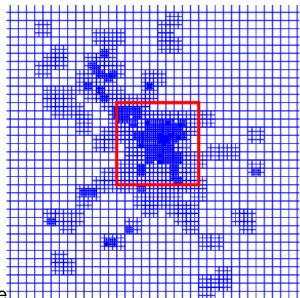


Cover all scales

Six scale intervals for all types of information are required from Local to Global:

- Global (the whole)
- Hemisphere / Continental / Europe) (10000 km perspective)
- National (1000 km perspective)
- Regional (100 km perspective)
- Commune (10 km perspective)
- Local (1 km and less perspective)



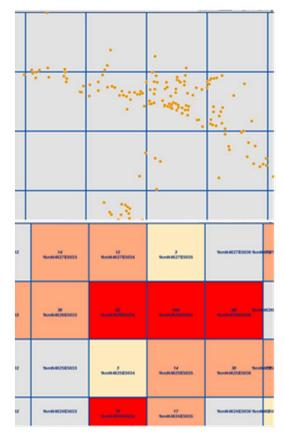


2014 Global Forum on the integration of statistical and ge



Separate storage and output

- Statistical micro-data are stored as point coordinates and not as map objects. Creating spatial statistical products is then primarily a question of aggregation.
- Geo-enabled statistical data warehouses with a common, single spatial reference system allow for a flexible combination of information according to their location.





How is the journey going?





Our common destination

- We want to build an information system for the sustainable development of our planet.
- We want to remain the key public authorities in our countries that are responsible for the production of reliable geospatial and statistical information.





Main obstacles for an integrated statisticalgeospatial information system

- Privacy concerns
- Unclear access to geospatial information and their licensing conditions
- Difficult funding of open geospatial data
- High resolution statistical information expensive
- Missing institutional framework for the cooperation between the statistical and geospatial information community
- No comprehensive European location strategy with a legal basis
- Absence of a well organised European user community





Relevant trends

- Increased use administrative and alternative data (Big Data) sources for statistics and geospatial information
- Industrialisation of information production
- Open data





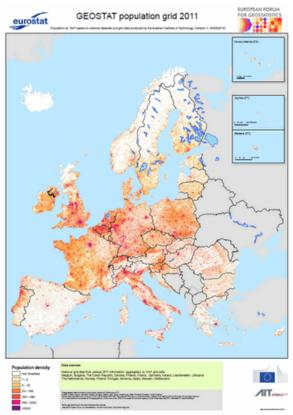
Some concrete action points

- Propose a single point-based, spatial reference framework for European statistics based on administrative address registers
- Define a set of spatial statistics products as part of the official statistics portfolio
- Include more statistical information in the INSPIRE infrastructure of geoportals
- We need to launch a debate on which information products need to be available at what level of detail. This must include an open discussion on the conceptual design of our information objects.



A joint global project – the next census

- Our shared responsibility a joint NSI, NMCA project
- Has the potential for fundamental change at national, European and even global level.
- Goal: annual 1km² population grids from 2021



29



2014 Global Forum on the integration of statistical and geospatial information

©NASA